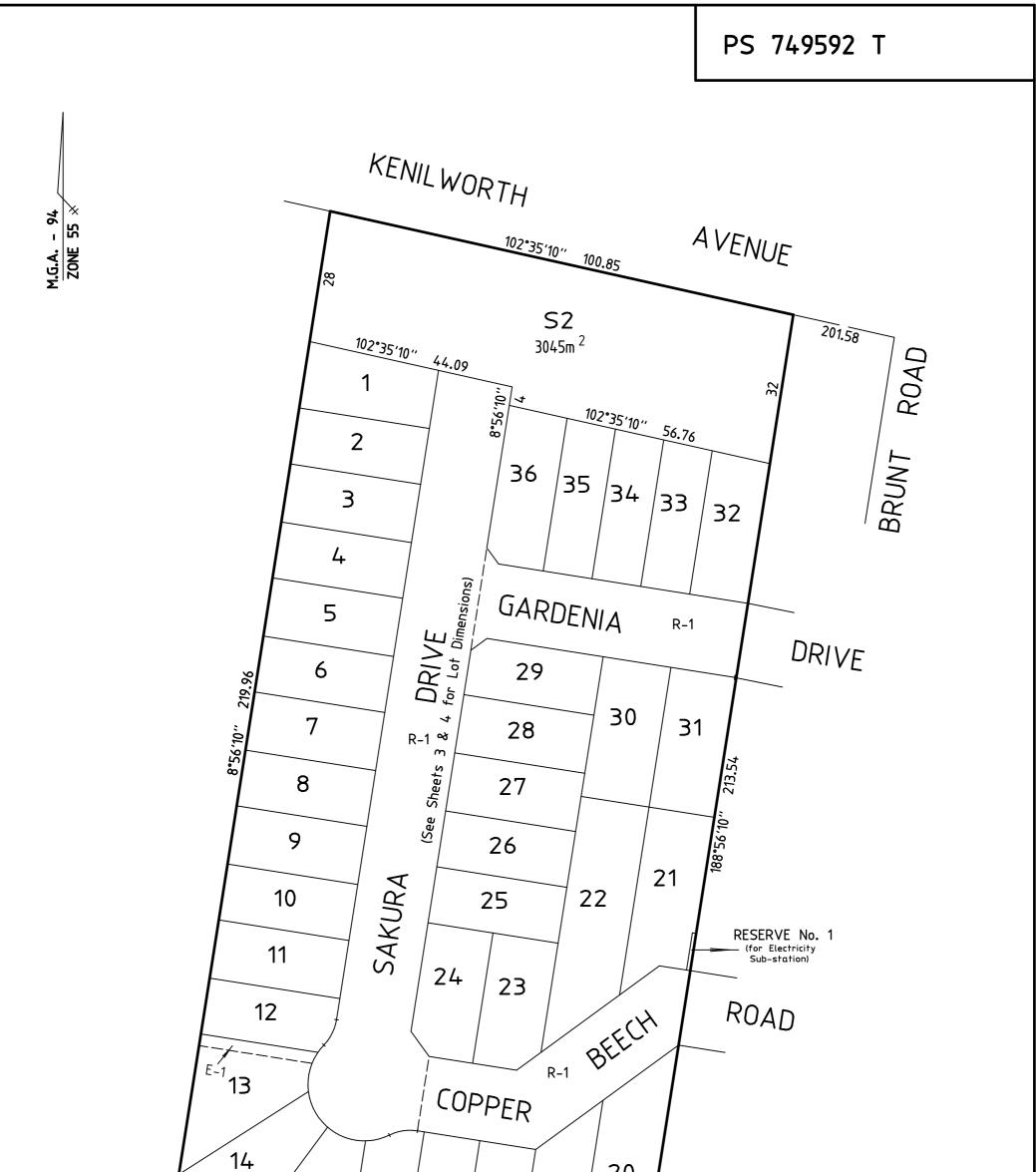
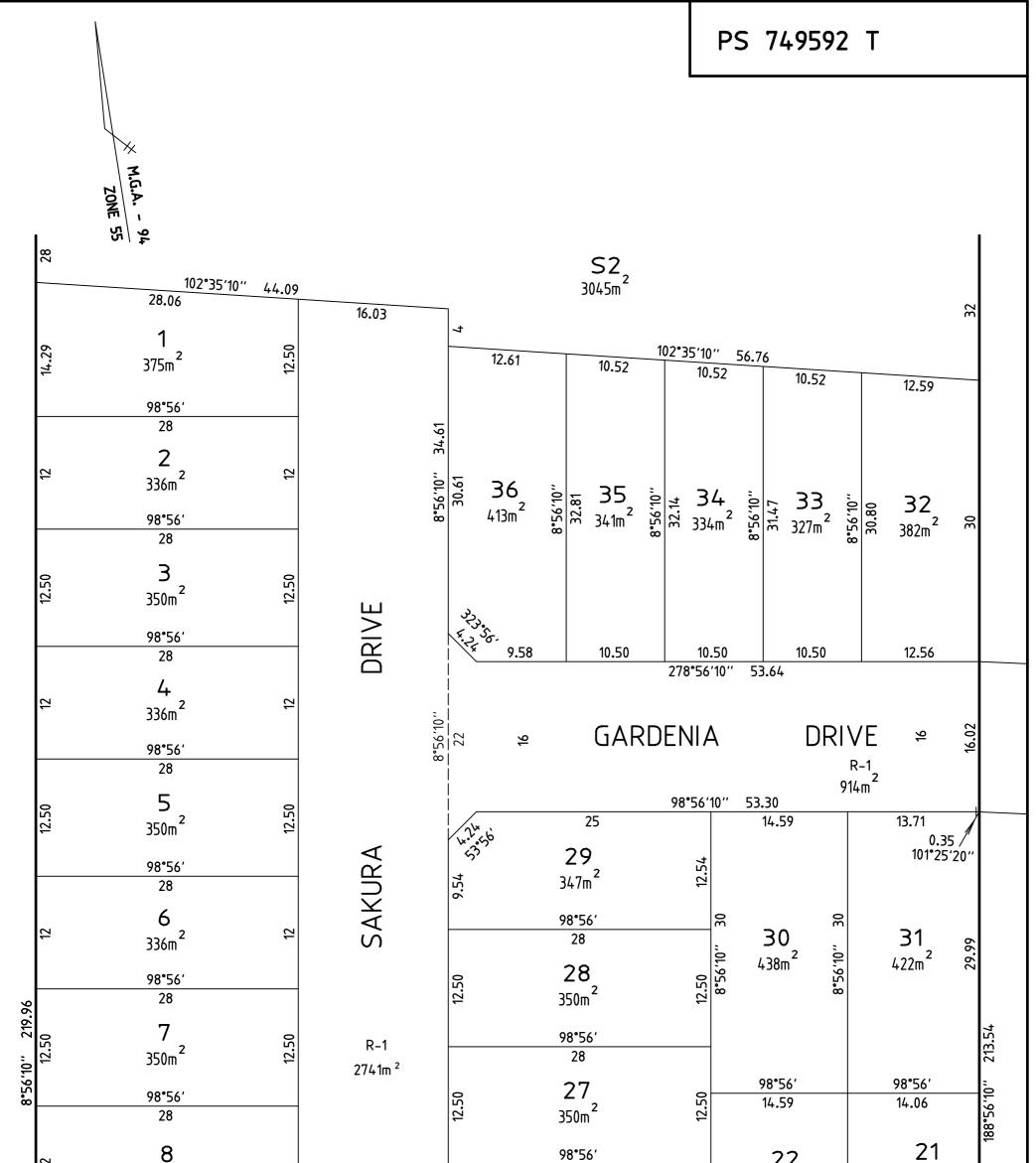
	PLAN OF	SUBDIVISI	ON		LRS USE ONLY	ł	PS 749592 T
LOCATION OF LAND					Council Name: Cardinia Shire Council		
PARISH : PAKENHAM		Council Reference Number: S16/110 Planning Permit Reference: T150659-1					
TOWNSHIP :		SPEAR Reference Number: S086333J					
SECTION :		Certification					
CROWN AI	LOTMENT :				This plan is certified under section 6 of the Subdivision Act 1988		
CROWN PO		31 (Pt)			Public Open Space A requirement for public open space under section 18 of the Subdivision Act 1988		
					has not been made		
TITLE REF		C/T. Vol. 9727	Fol. 747		Digitally signed by: Ki	im Carson fo	or Cardinia Shire Council on 06/09/2017
LAST PLA	N REFERENCE :	LOT 1 ON TP 13	5565H				
POSTAL A (At time of su		No. 224 KENILW BEACONSFIELD, 3		-			
MGA94 Co-ordinates : (of approx. centre of E 358 325 ZONE : 55 land in plan) N 5786 015							
VE	STING OF ROAL	DS AND/OR RESE	RVES		NOTATIONS		
IDENTIFIE	ENTIFIER COUNCIL/BODY/PERSON			OTHER PURPOSE OF PLAN			
ROAD R-	ROAD R-1 CARDINIA SHIRE COUN		OUNCIL		To create a Restriction (See Sheets 5 & 6).		
RESERVE	No. 1 AUS	SNET ELECTRICITY S	ERVICES PTY	LTD			
	NO1	TATIONS					
DEPTH LIMIT		not apply.					
This is a SPEAR plan. Survey: This plan is based on survey. This survey has been connected to permanent marks no.(s) 20 & 535							
in Proclaimed STAGING: TI	d Survey Area N his is a staged lanning Permit No	o. 71 subdivision					
EASEMENT INFORMATION							
LEGEND:	nant Easement	E – Encu	Easement	R – En	cumbering Easement (Road)		
Easement Reference	Purpo	ose	Width (metres)		Origin		Land Benefited/In Favour Of
E-1	DRAINAGE 2.5		HIS PLAN	CAR	RDINIA SHIRE COUNCIL & LOTS ON THIS PLAN		

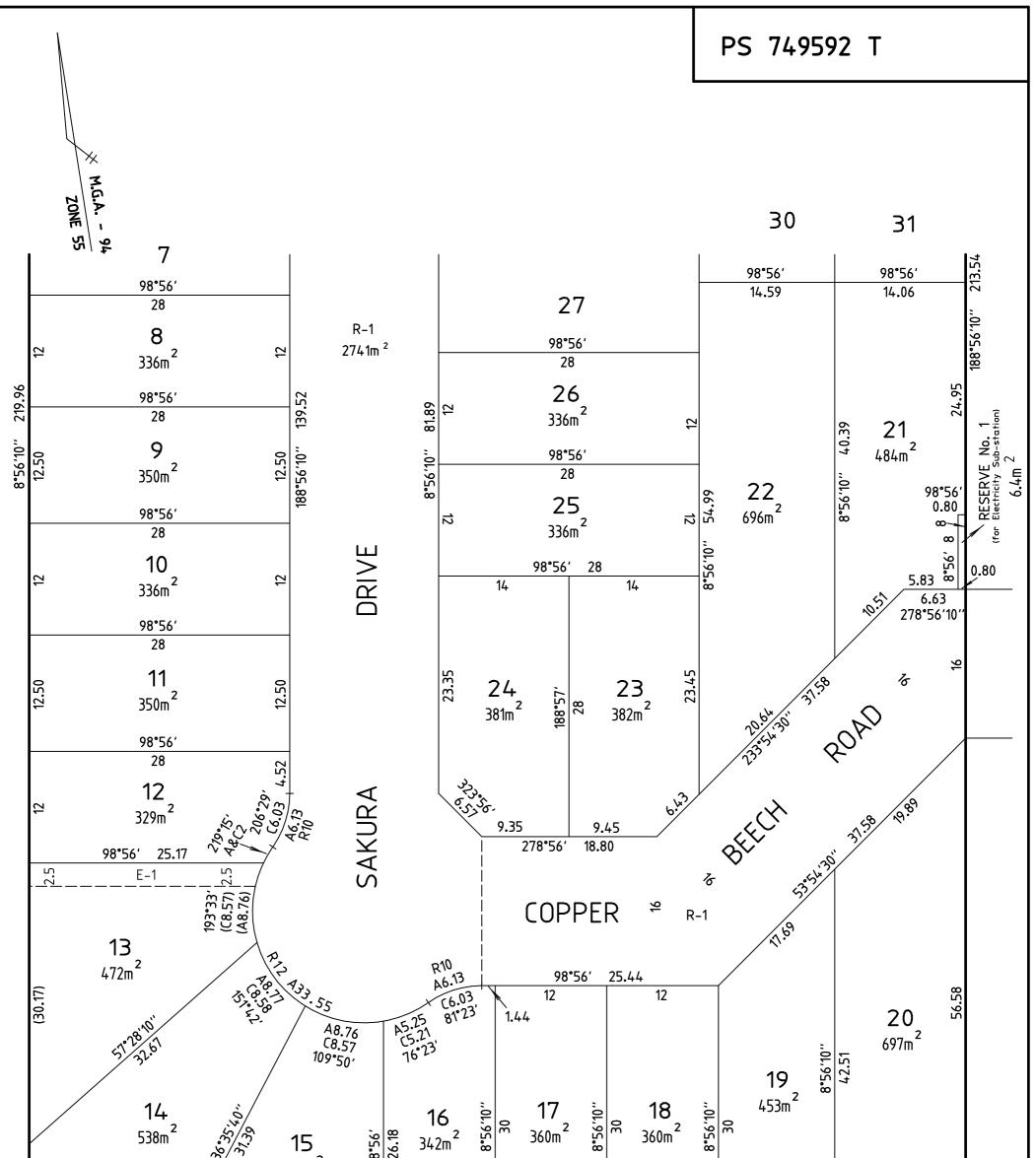
RODNEY AUJARD & ASSOCIATES Licensed Land Surveyors	Surveyors	Ref. 18545		Original Sheet Size : A3	SHEET 1 OF 6
Level 1, 325 Camberwell Road, CAMBERWELL. 3124. Ph. 9813 2222 Fax. 9813 2244 aujard@bigpond.net.au	Surveyor, Surveyor's Plan	by: Geoff Peter Sutherland, License Version (V6), EAR Ref: S086333J	d		



14 15	16 17 18 19 20 78°56′10″ 100.64	
RODNEY AUJARD & ASSOCIATES Licensed Land Surveyors	Scale 8 0 8 16 24 32 40 1:800 Lengths are in metres	Original Sheet Size : A3 SHEET 2
Level 1, 325 Camberwell Road, CAMBERWELL. 3124. Ph. 9813 2222 Fax. 9813 2244 aujard@bigpond.net.au	Digitally signed by: Geoff Peter Sutherland, Licensed Surveyor, Surveyor's Plan Version (V6),	Digitally signed by: Cardinia Shire Council, 06/09/2017,
Surveyors Ref. 18545	04/07/2017, SPEAR Ref: S086333J	SPEAR Ref: S086333J



0 5		28	22	
		26		
	-			
RODNEY AUJARD & ASSOCIATES Licensed Land Surveyors		+ 0 4 8 12 16 20 Lengths are in metres	Original Sheet Size : A3	SHEET 3
Level 1, 325 Camberwell Road, CAMBERWELL. 3124. Ph. 9813 2222 Fax. 9813 2244 aujard@bigpond.net.au	Surveyor,	Digitally signed by: Geoff Peter Sutherland, Licensed Surveyor, Surveyor's Plan Version (V6),		
Surveyors Ref. 18545		04/07/2017, SPEAR Ref: S086333J		



425m ²	×7 8						
	12	12	12	12.50	14.06		
278°56′10′′ 100.64							
RODNEY AUJARD & ASSOCIATES	Scale 4 0						
			47 20				
Licensed Land Surveyors	1:400 Linut			Original Sheet Size : A3	SHEET 4		
		Lengths are in me	tres	-	SHEET 4		

PS 749592 T

CREATION OF RESTRICTION

UPON REGISTRATION OF THIS PLAN THE FOLLOWING RESTRICTION IS TO BE CREATED

LAND TO BENEFIT : LOTS 1 to 36 ON THIS PLAN

LAND TO BE BURDENED : LOTS 1 to 36 ON THIS PLAN

DESCRIPTION OF RESTRICTION :

THE REGISTERED PROPRIETOR OR PROPRIETORS FOR THE TIME BEING OF LOTS 1 to 36 ON THIS PLAN SHALL NOT :

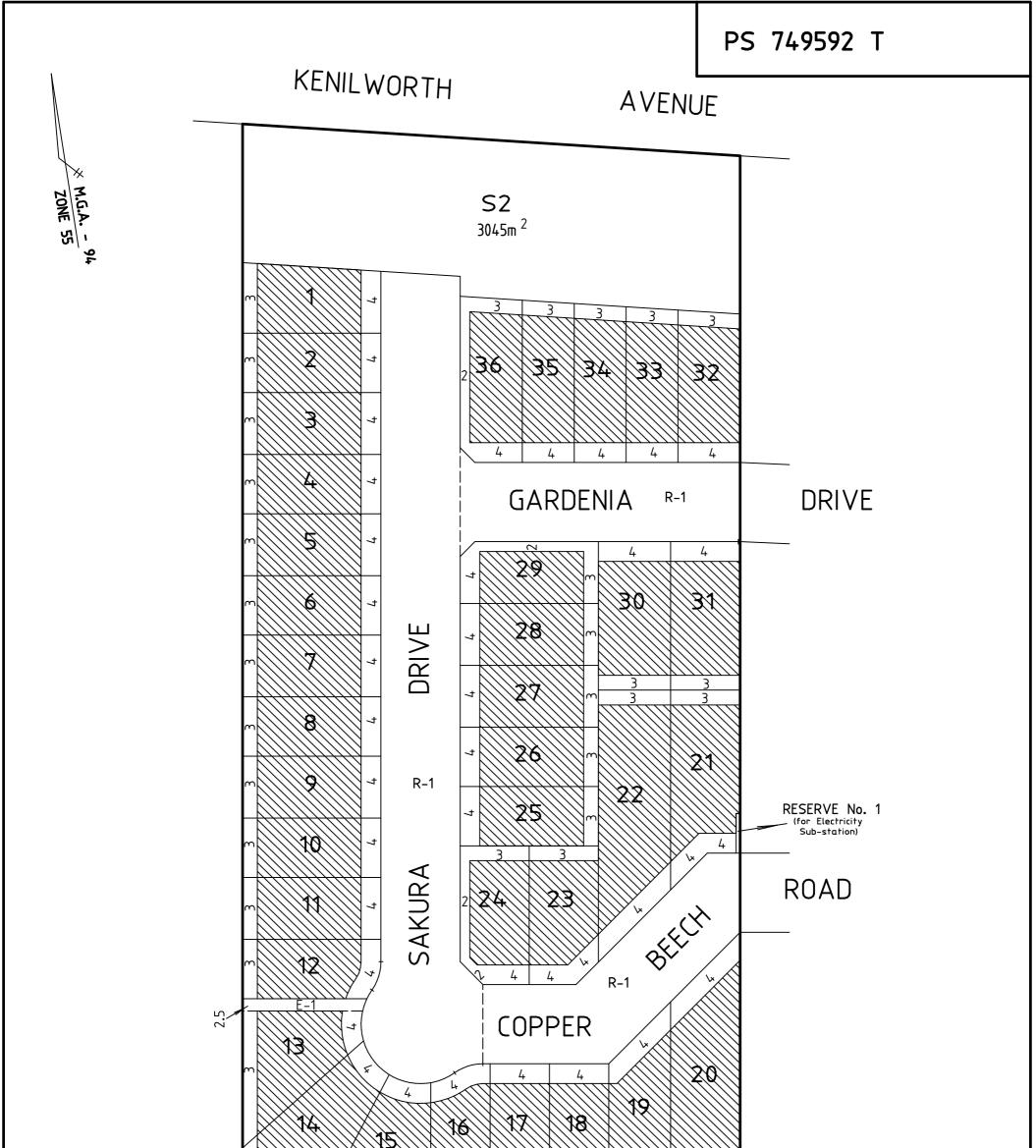
- (i) BUILD OR ALLOW TO BE BUILT ON THE LAND, ANY DWELLING OUTSIDE THE BUILDING ENVELOPE AS SHOWN IN THE SCHEDULE BELOW.
- (ii) BUILD OR ALLOW TO BE BUILT ANY DWELLING OTHER THAN IN ACCORDANCE WITH THE ENDORSED BUILDING DESIGN GUIDELINES ATTACHED TO PLANNING PERMIT No. T150659-2, ISSUED BY CARDINIA SHIRE COUNCIL, OR AS AUTHORISED BY A FURTHER PERMIT.

THIS RESTRICTION WILL EXPIRE 2 YEARS AFTER THE ISSUE OF AN OCCUPANCY PERMIT FOR THE DWELLING ON THE RESPECTIVE LOT.

SCHEDULE

See Sheet 6

RODNEY AUJARD & ASSOCIATES Licensed Land Surveyors Level 1, 325 Camberwell Road, CAMBERWELL. 3124.	Scale Lundous I I I I I Lengths are in metres	Original Sheet Size : A3 SHEET 5
Ph. 9813 2222 Fax. 9813 2244 aujard@bigpond.net.au	Digitally signed by: Geoff Peter Sutherland, Licensed Surveyor, Surveyor's Plan Version (V6),	Digitally signed by: Cardinia Shire Council, 06/09/2017,
Surveyors Ref. 18545	04/07/2017, SPEAR Ref: S086333J	SPEAR Ref: S086333J







RODNEY AUJARD & ASSOCIATES Licensed Land Surveyors	Scale 1:750	7.507.51522.53037.5Original SheetLundhultIIIIIILengths are in metresSize : A3Size : A3
Level 1, 325 Camberwell Road, CAMBERWELL. 3124. Ph. 9813 2222 Fax. 9813 2244 aujard@bigpond.net.au	Surveyor,	ned by: Geoff Peter Sutherland, Licensed Plan Version (V6), Digitally signed by: Cardinia Shire Council, 06/09/2017,
Surveyors Ref. 18545	04/07/2017,	SPEAR Ref: S086333J SPEAR Ref: S086333J